

# **SR 535 CORRIDOR PLANNING STUDY**

AN FDOT PROJECT | FROM US 192 TO INTERSTATE 4

# **Title VI Compliance**

The Florida Department of Transportation complies with various nondiscrimination laws and regulations, including Title VI of the Civil Rights Act of 1964 and the Americans with Disabilities Act (ADA).

Public participation is solicited without regard to race, color, national origin, age, sex, religion, disability or family status. Persons wishing to express their concerns relative to FDOT compliance with Title VI may do so by contacting either:

**District 5 Office Florida Department of Transportation** 

Jennifer Smith **District 5 Title VI Coordinator** 719 South Woodland Boulevard **DeLand, FL 32720** (386) 943-5367 Jennifer.Smith2@dot.state.fl.us

**Central Office Florida Department of Transportation** 

**Jacqueline Paramore State Title VI Coordinator** 605 Suwannee Street, MS 65 **Tallahassee, FL 32399-0450** (850) 414-4753 Jacqueline.Paramore@dot.state.fl.us



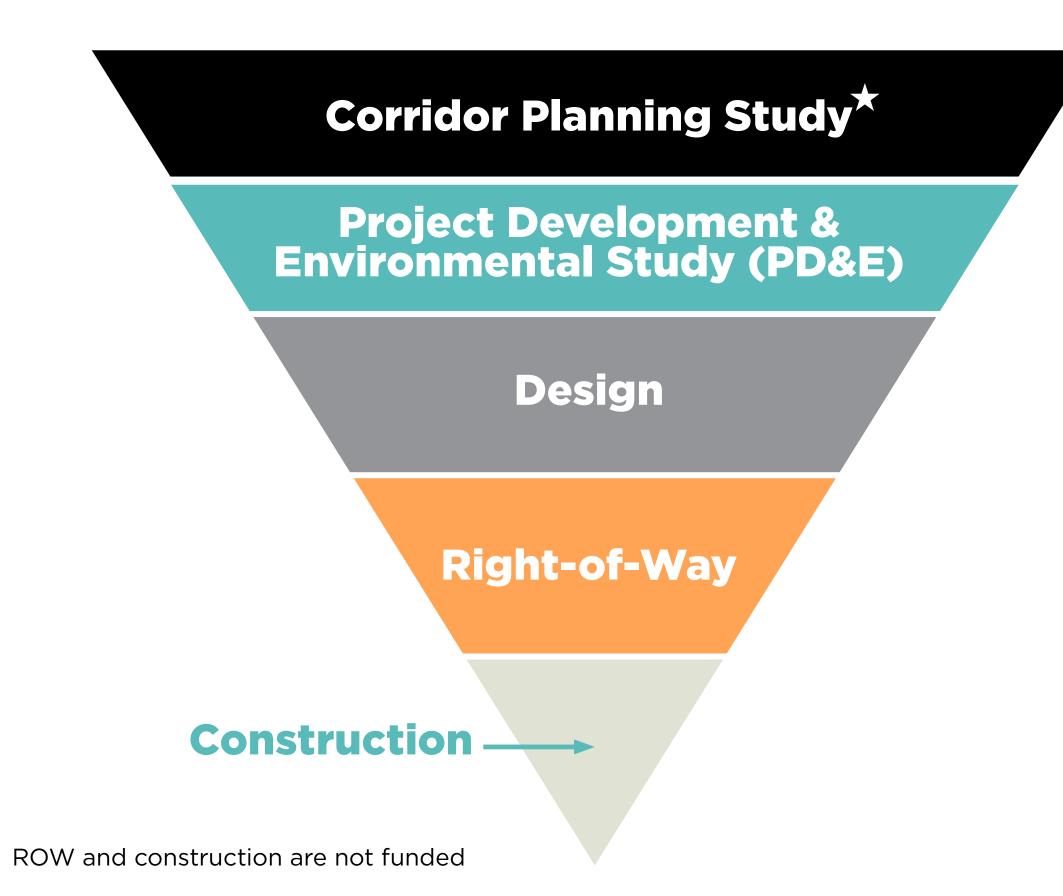


## **SR 535 CORRIDOR PLANNING STUDY**

### AN FDOT PROJECT | FROM US 192 TO INTERSTATE 4

### Why You Are Here:

- To participate in the Corridor Planning Study process
- To review the existing conditions issues and opportunities along SR 535
- To provide your thoughts, concerns, and comments regarding the project





### **Stay Informed by:**

By visiting our website www.cflroads.com

By contacting Ms. Heather Garcia Florida Department of Transportation District 5

> 719 S. Woodland Boulevard Deland, Fl. 32720 (386) 943-5077 heather.garcia@dot.state.fl.us

### Where We Are:

- Participate in open discussion with the project team
- Ask questions about specific aspects of the project
- Fill out a comment form with your input
- Request a small group / neighborhood meeting

### 2016

TASK	FEB	MAR	APR	MAY	JUN	JUL	AUG	SEP	ост	NOV	DEC	JAN	FEB	MAR	APR	MAY	JUN	JUL
Begin Study	$\star$																	
Existing Conditions Analysis																		
Project Visioning Team Kick-Off Meeting			$\star$															
Future Conditions Analysis/Purpose & Need																		
Project Visioning Team Meeting #1										$\star$								
<b>Existing Conditions Public Meeting</b>											$\star$							
Alternatives Development																		
<b>Project Visioning Team Meeting #2</b>														$\star$				
Project Visioning Team Meeting #3																$\star$		
Alternatives Development Public Meeting																		$\star$
Project Wrap Up																		

### How Can You Get Involved?







#### **TONIGHT'S AGENDA**

5:30 PM to 6:00 PM **OPEN HOUSE** 

6:00 PM to 6:30 PM PRESENTATION

6:30 PM to 7:30 PM **OPEN HOUSE** 

#### **CONTACT US**

FDOT PROJECT MANAGER:

Heather Garcia FDOT District 5

719 S. Woodland Blvd. Deland, FL 32720 heather.garcia@dot.state.fl.us 386.943.5077

#### STUDY TEAM PROJECT MANAGER:

Travis Hills, PE Kittelson & Associates, Inc.

225 E Robinson St. Suite 450 Orlando, FL 32801 thills@kittelson.com 407.540.0555



#### **SR 535 CORRIDOR PLANNING STUDY**

AN FDOT PROJECT | FROM US 192 TO INTERSTATE 4

#### **PUBLIC MEETING**



#### \_\_\_\_\_

Welcome!

Welcome to the State Road (SR) 535 Corridor Planning Study Existing Conditions Public Meeting! The study, which is the first phase in the transportation development process, is evaluating a range of multi-modal (roadway and pedestrian) improvements to address roadway capacity, traffic operations, safety, pedestrian connectivity and other factors on the segment of SR 535 between US 192 in Osceola County to I-4 in Orange County.


TUESDAY, DECEMBER 13, 2016

This Public Meeting is the first of two meetings being held throughout the 18 month planning study. The purpose of the meeting is to present initial findings related to existing and future conditions and receive input from interested stakeholders.

See Large Map on Reverse Side

#### **Next Steps**

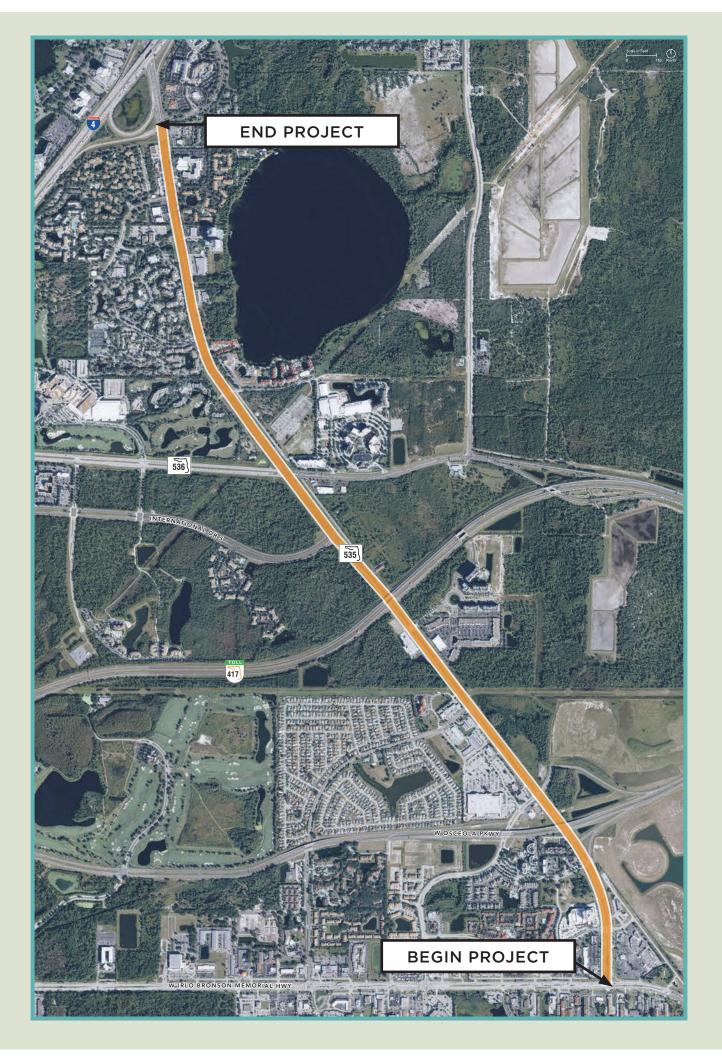
The next steps in the Corridor Planning Study process will be to develop a variety of potential roadway concepts that meet the future needs of the corridor. These options will be presented at the Second Public Meeting anticipated to take place in the summer of 2017.



#### Your Input is Valuable!

Anyone wishing to submit written statements may do so at this meeting, or by sending them to Ms. Heather Garcia or Mr. Travis Hills as indicated to the left. The public comment period will remain open until close of business December 30, 2016.

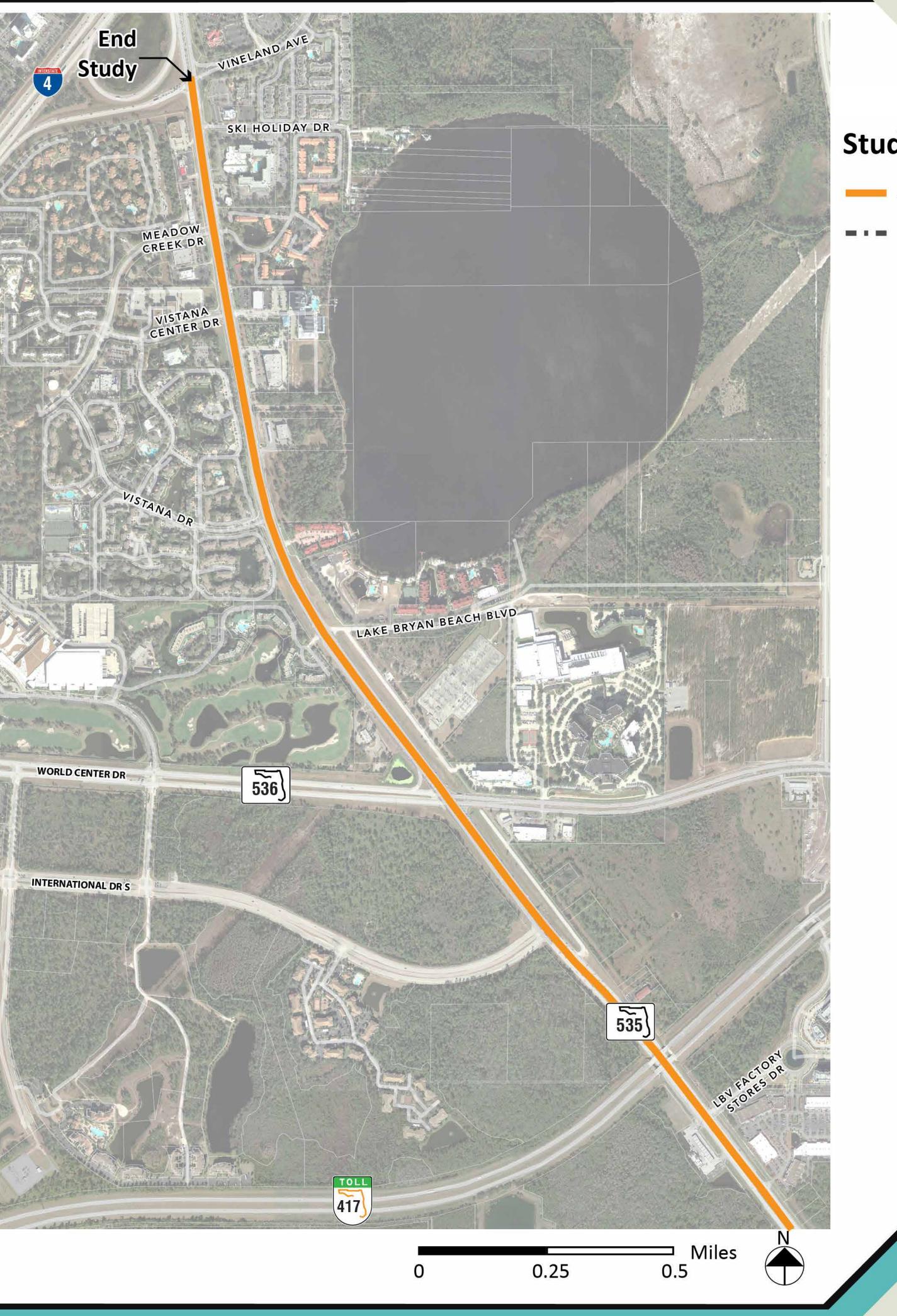
For more information, please visit www.cflroads.com







Aerial Image Fly Date: March 2016

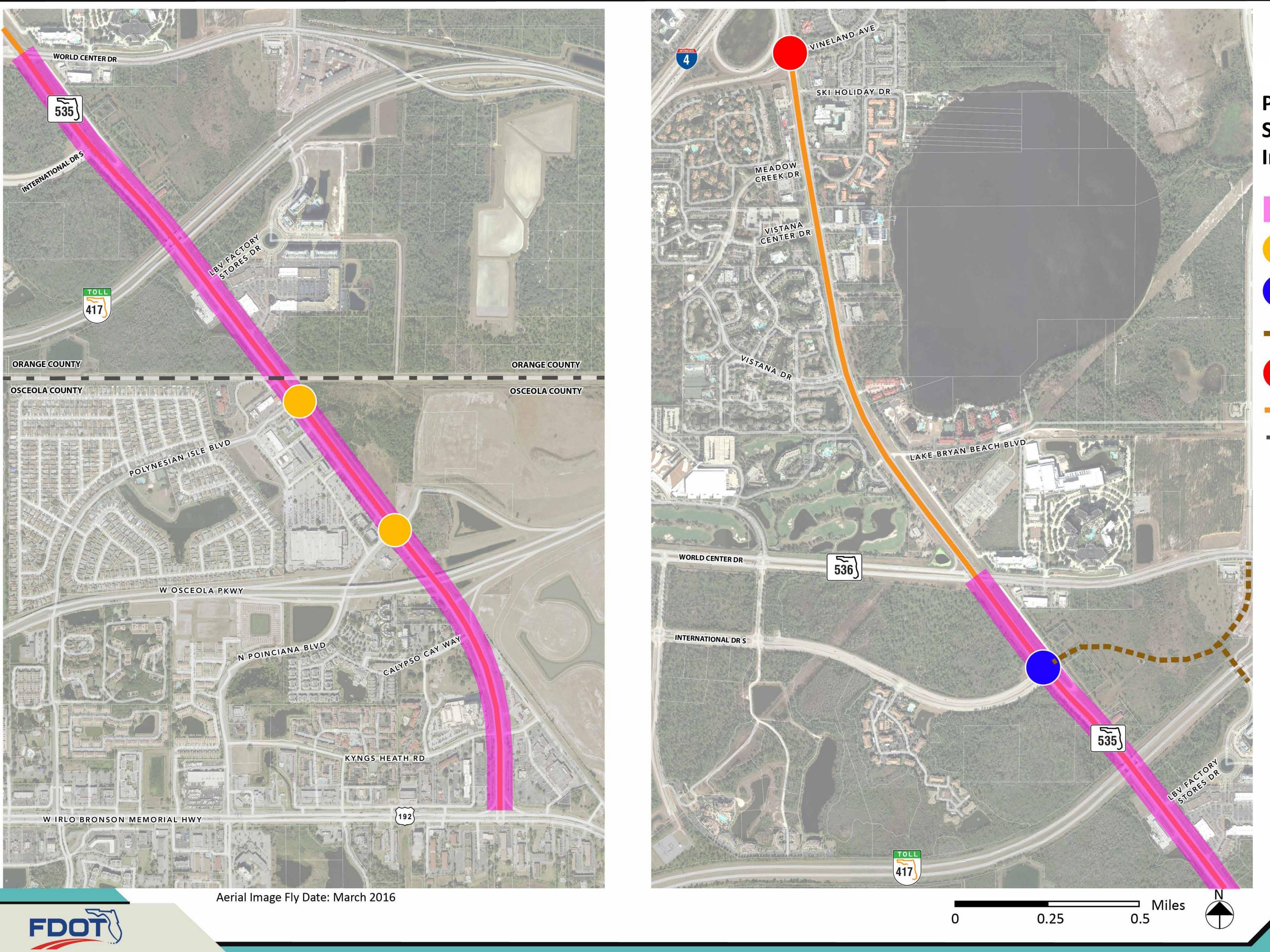


### **Study Corridor**

Study Corridor

⇔ ふ SR 535) ネ 🖨

County Line



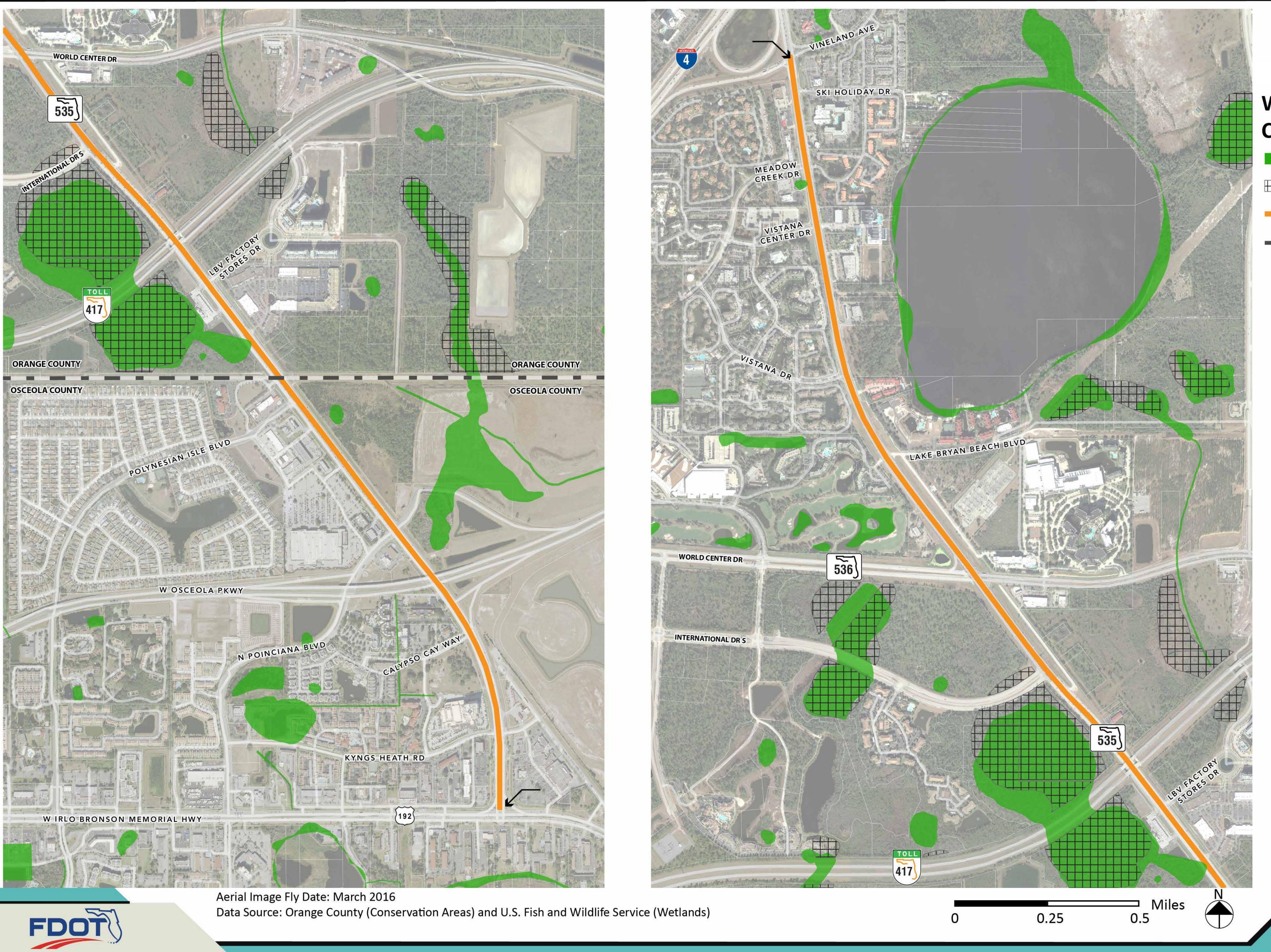


### Previous / Ongoing **Studies and Future** Improvement Projects

- SR 535 Six Lane Widening Feasibility Assessment
- Osceola County Red-Light Camera Study
- SR 535/International Drive Signal Construction
- SR 535/International Drive Intersection Connection
  - SR 535/Vineland Avenue Intersection Improvements

⇔ 5 SR 535 \* 🖨

- Study Corridor
- = = County Line

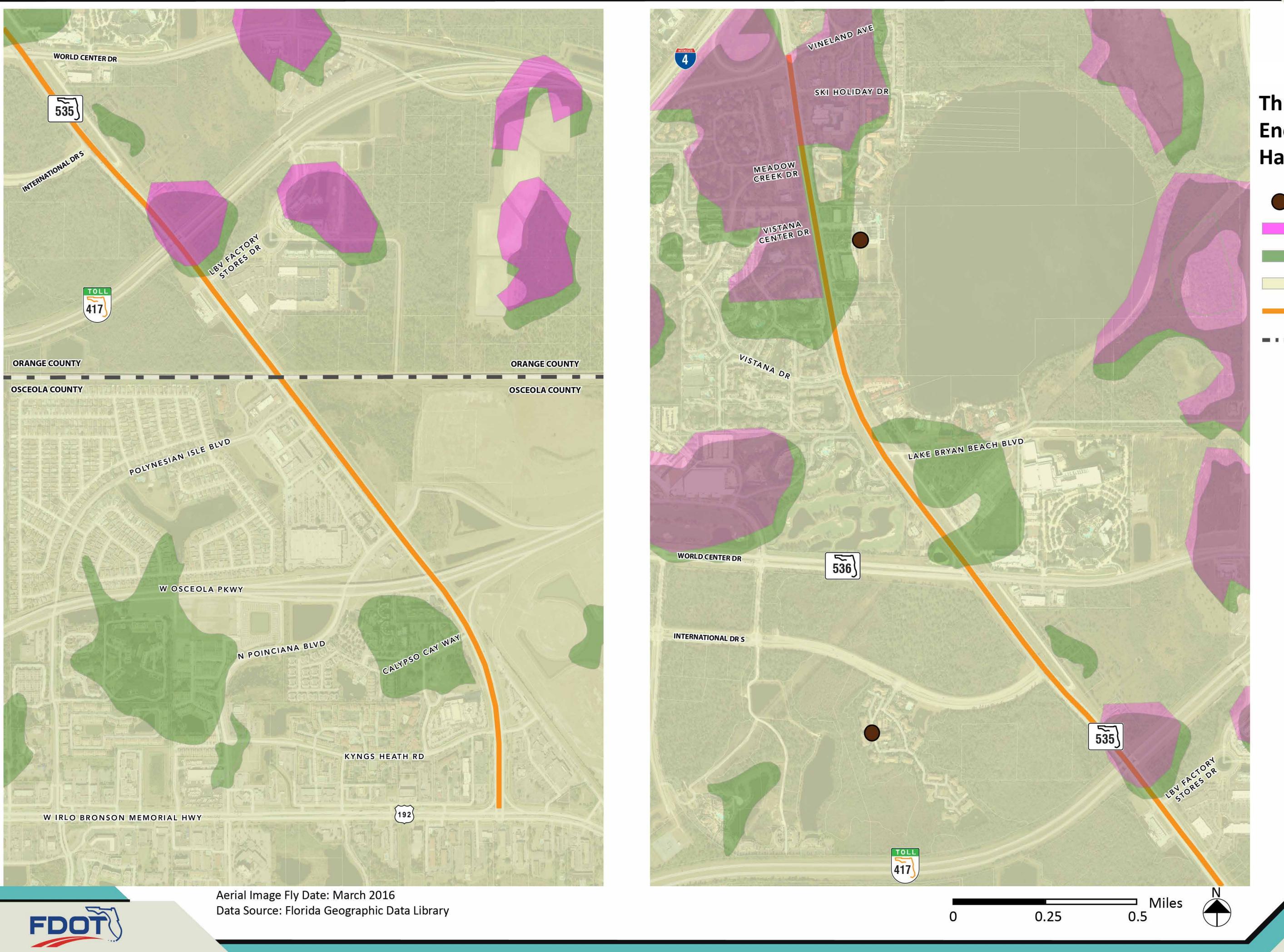


### Wetlands and **Conservation Areas**

- Wetlands
- Conservation Areas

↔ SR 535 🕅 🛱

- Study Corridor
- 💶 🚛 County Line

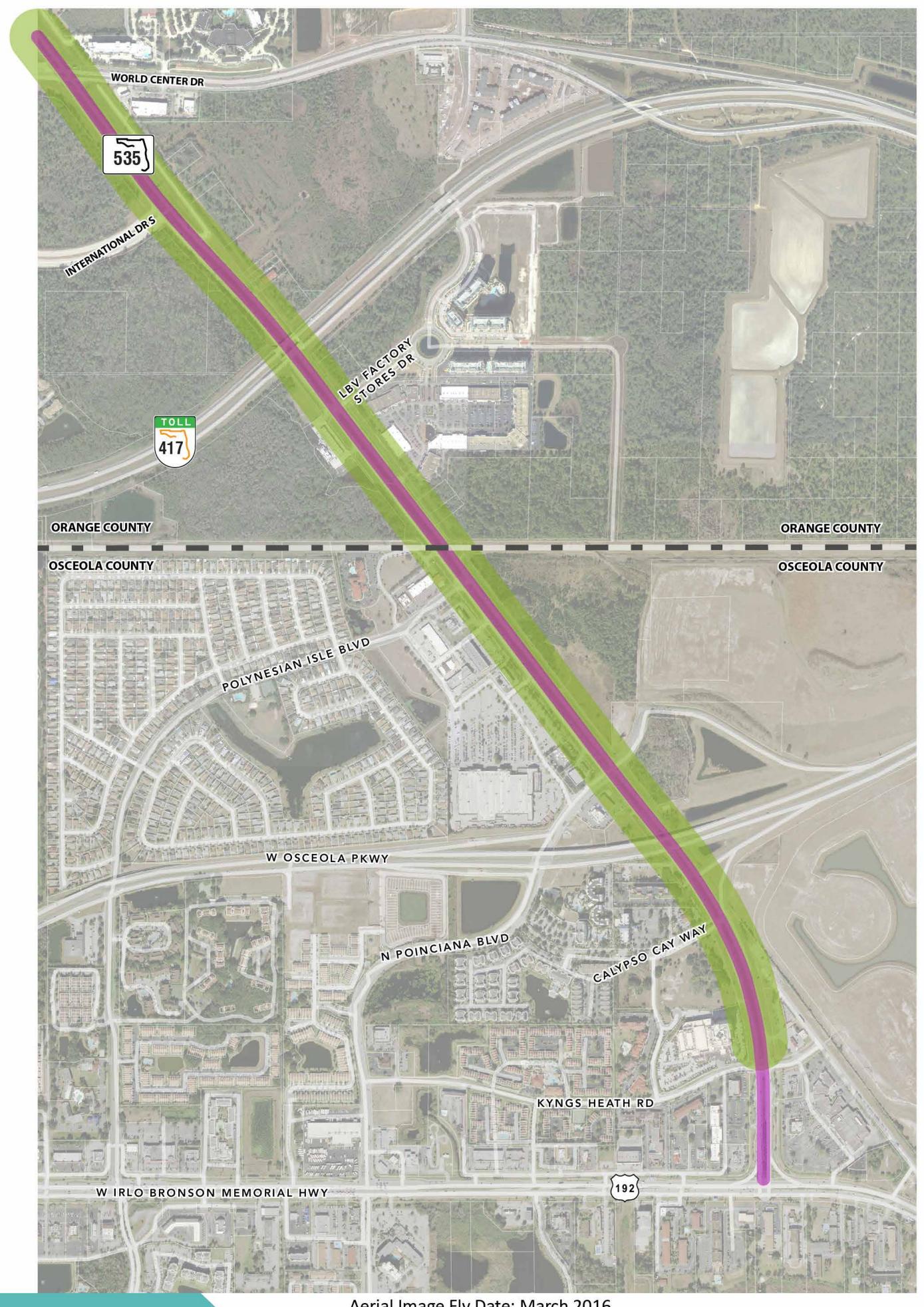


### Threatened & Endangered Species' Habitat

Black Bear Occurrences
Scrub Jay Habitat
Sand Skink Habitat
Caracara Habitat
Study Corridor

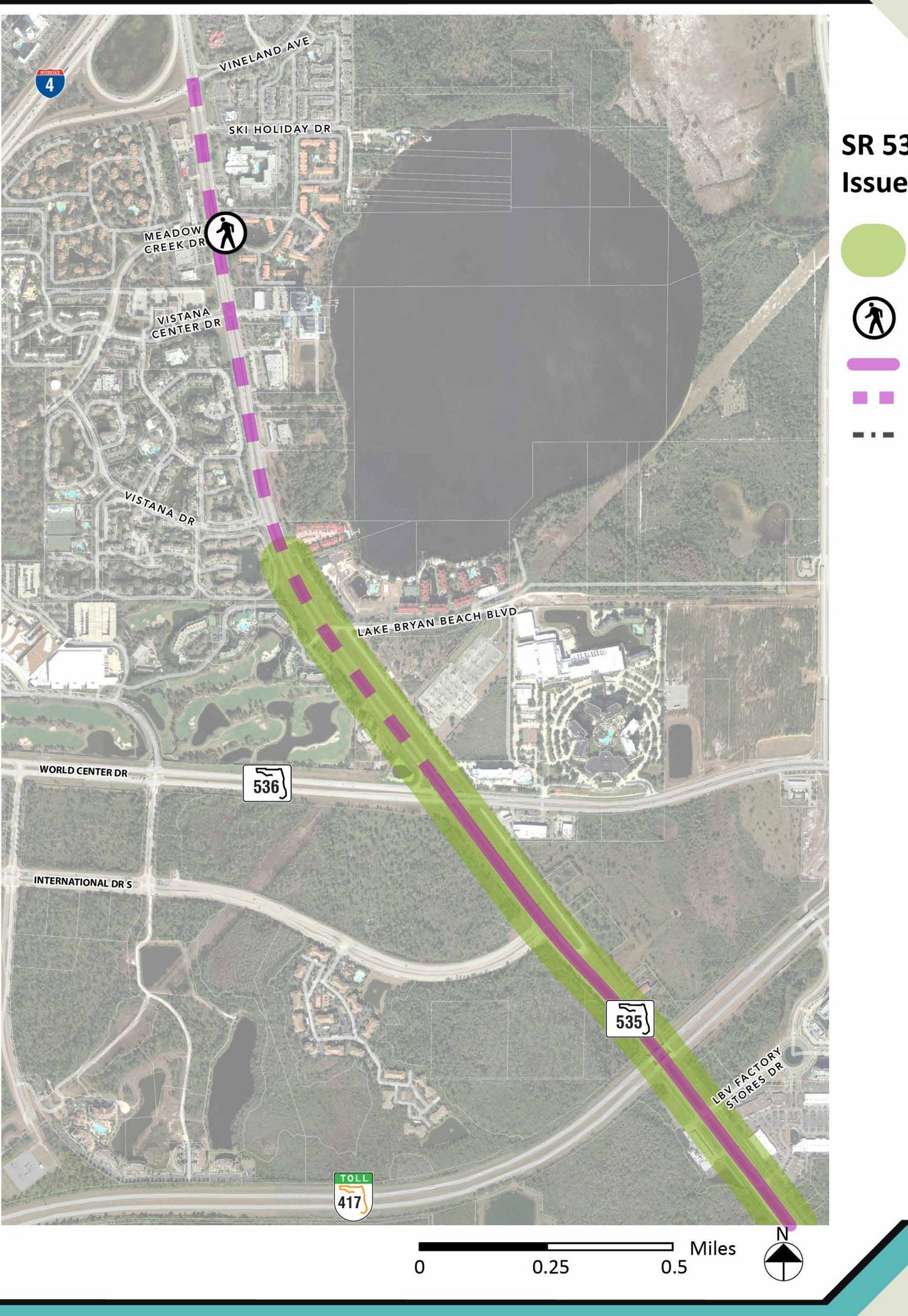
↔ SR 535 \* 🖨

💶 🚛 County Line



FDOT

Aerial Image Fly Date: March 2016



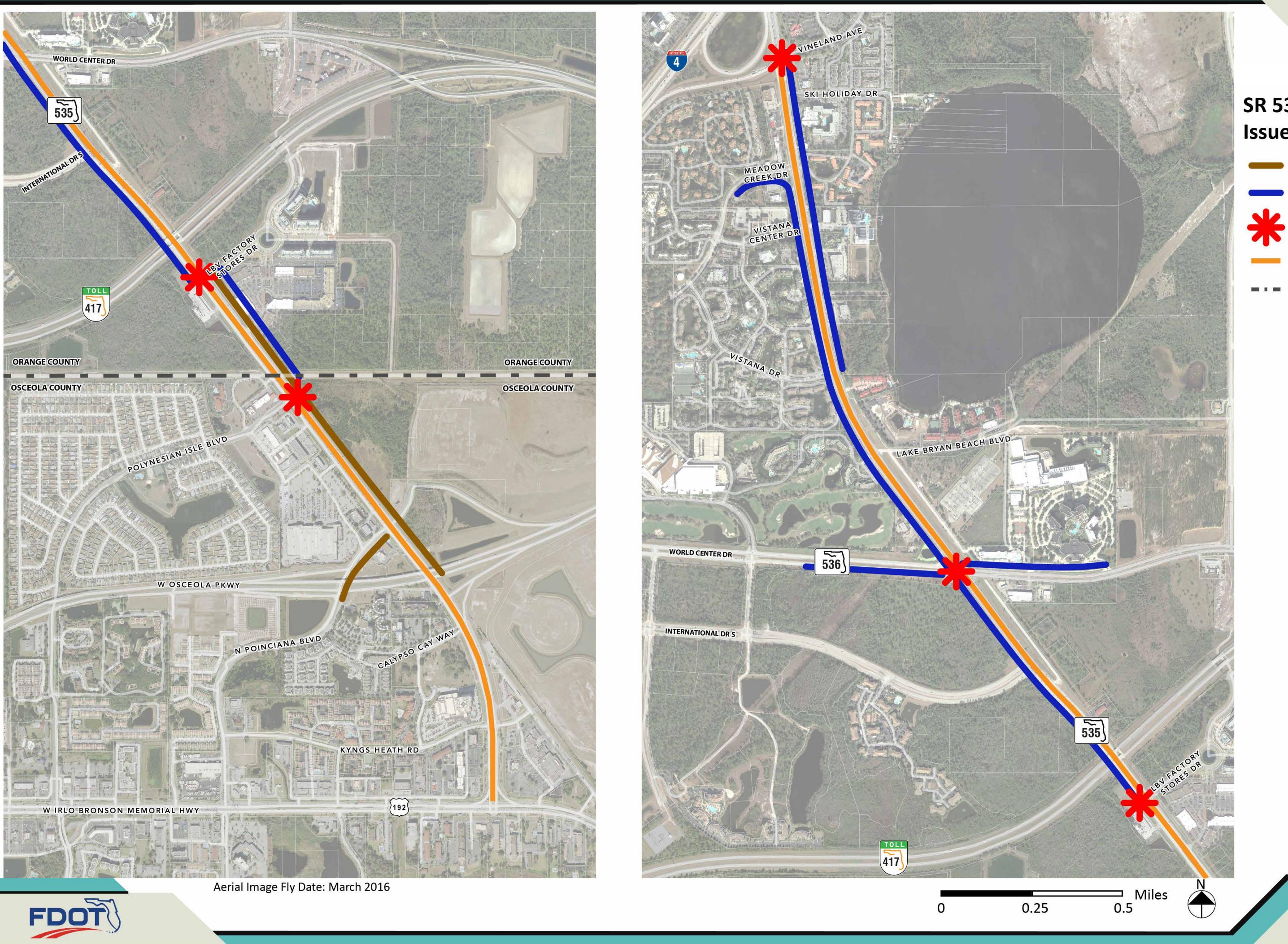
### SR 535 Multimodal Issues & Opportunites

Enhance Pedestrian & Bicycle Facilities

Pedestrian Safety Emphasis Intersection

↔ SR 535 × 🖨

- Add Transit Service
- Enhace Transit Service
- County Line

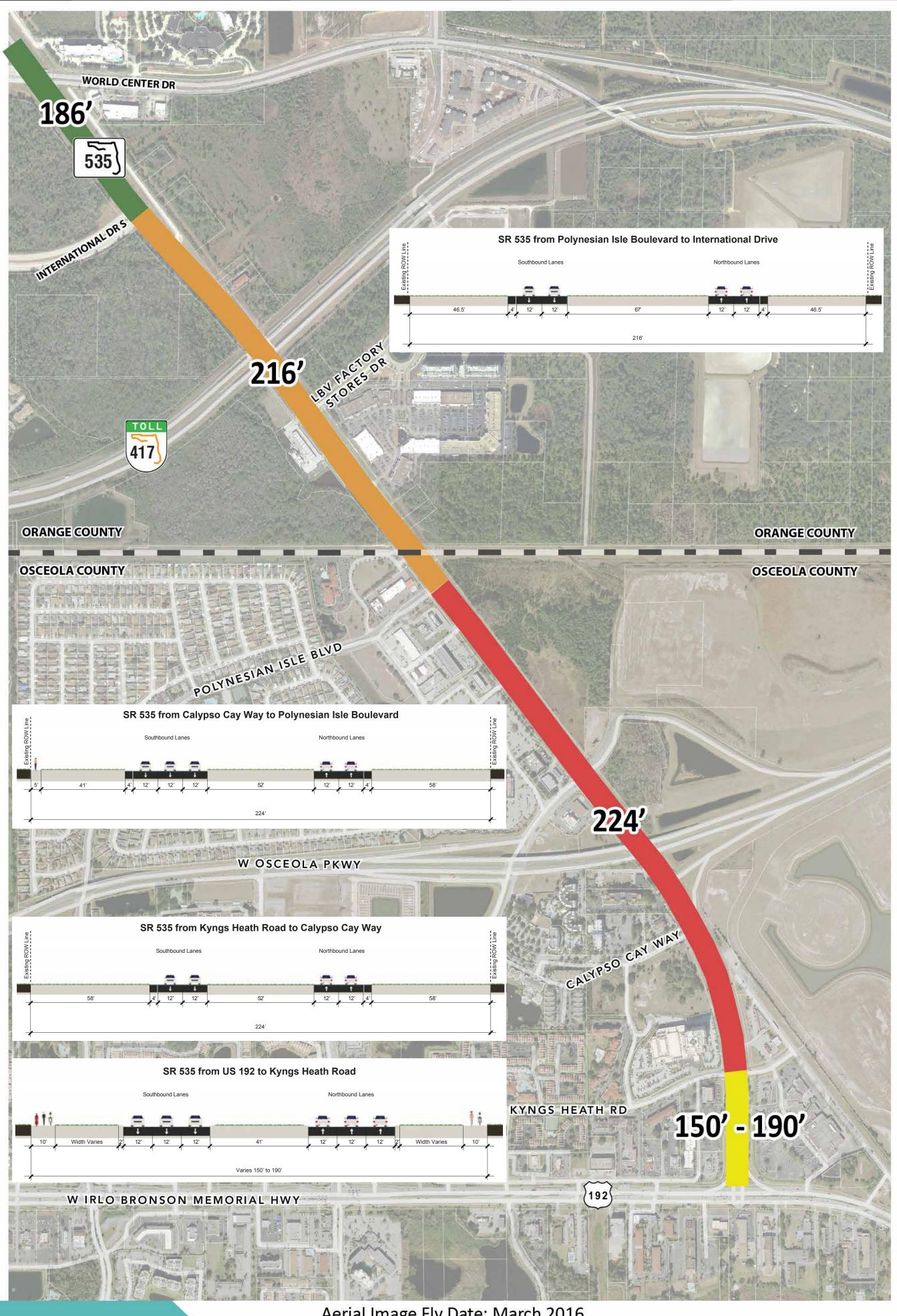


### SR 535 Vehicular Issues & Opportunites

- AM Peak Hour Queuing
- PM Peak Hour Queuing
- High Crash Frequency Intersections

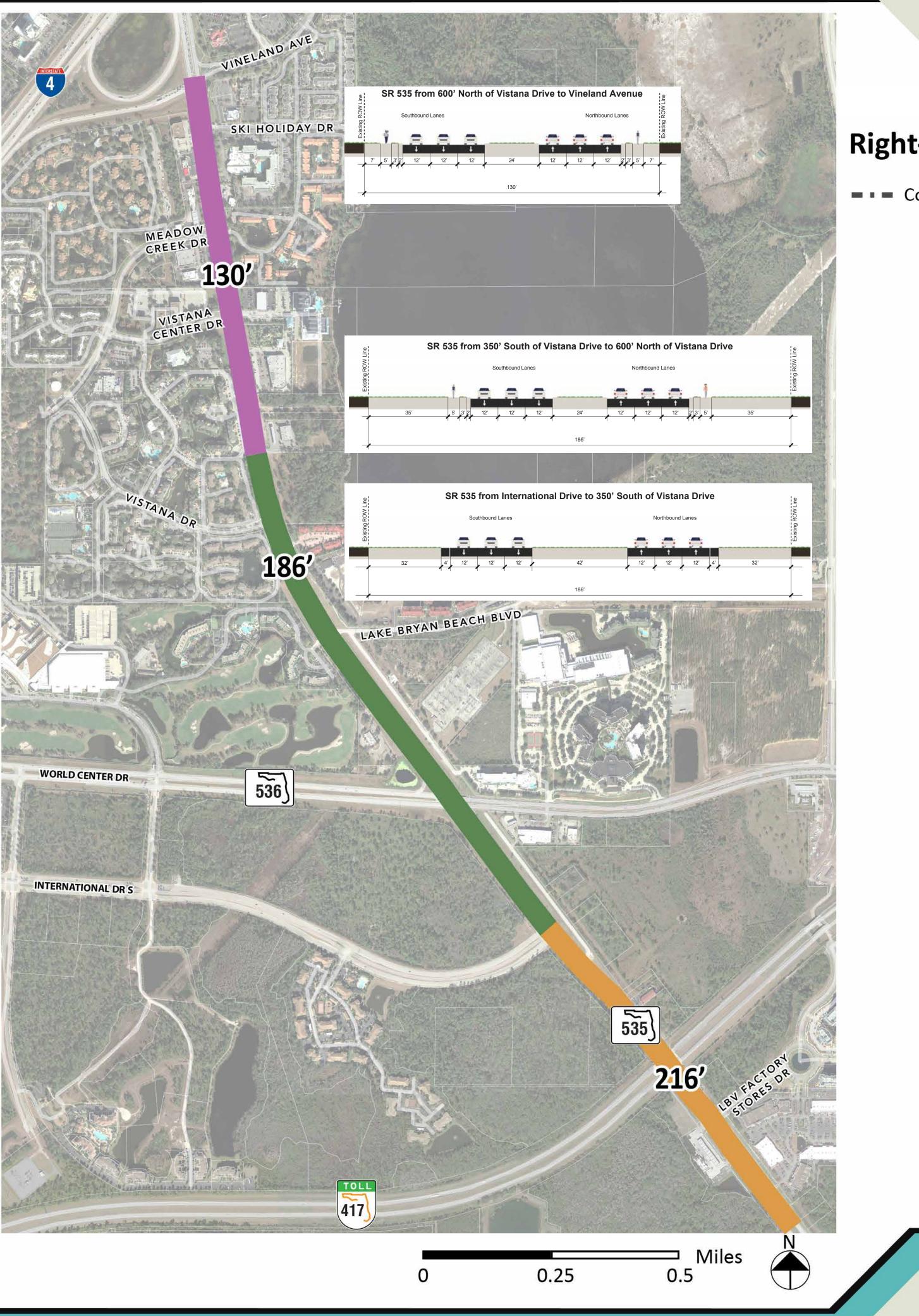
↔ SR 535 \* 🖨

- Study Corridor
- County Line ----





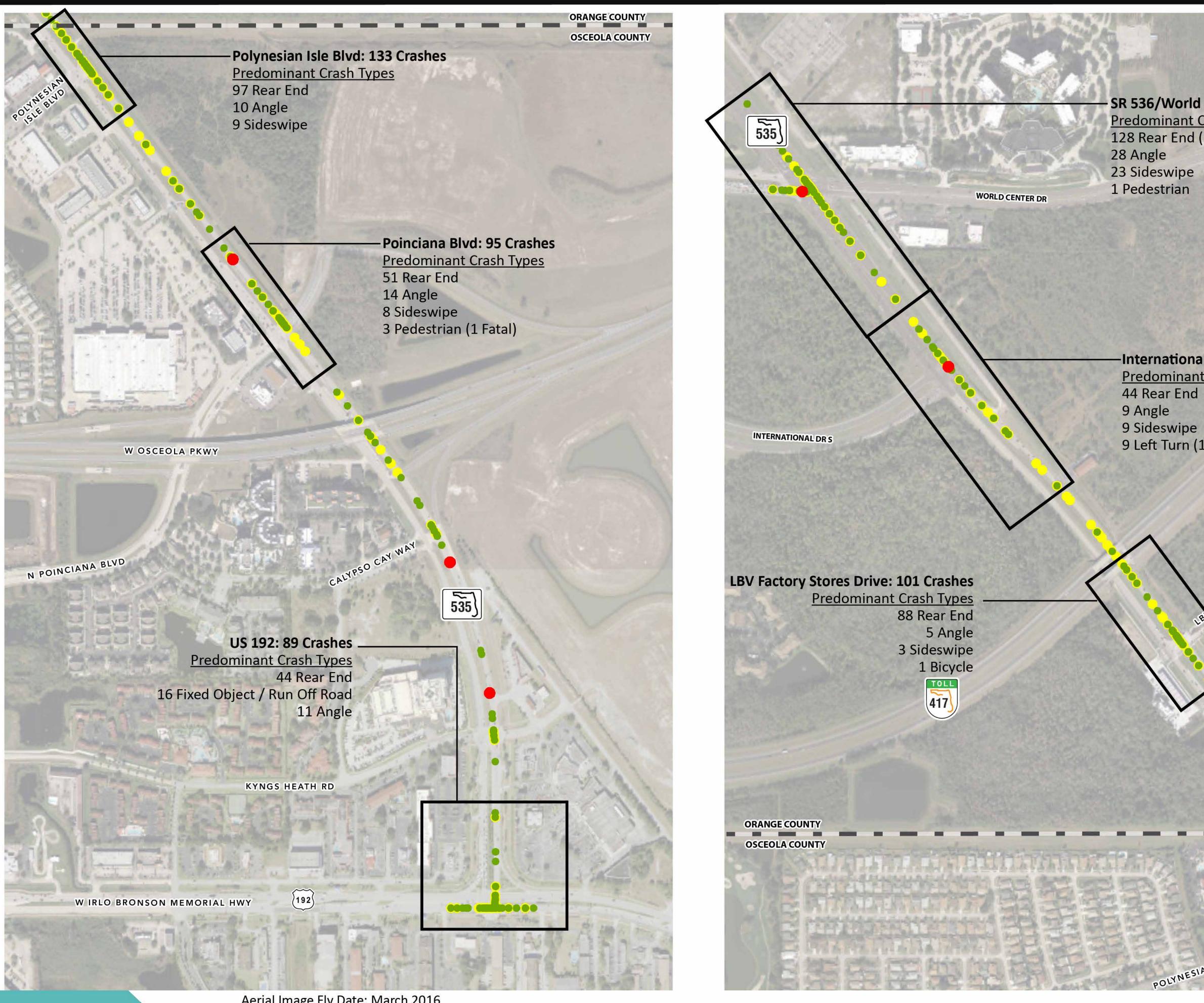
Aerial Image Fly Date: March 2016



### **Right-Of-Way**

⇔ 50 SR 535 × 🖨

Example 1 County Line



FDOT

Aerial Image Fly Date: March 2016 Data Source: FDOT CARS Crash Data: 2010-2014

0

SR 536/World Center Drive: 212 Crashes Predominant Crash Types 128 Rear End (1 Fatal) Lindi .

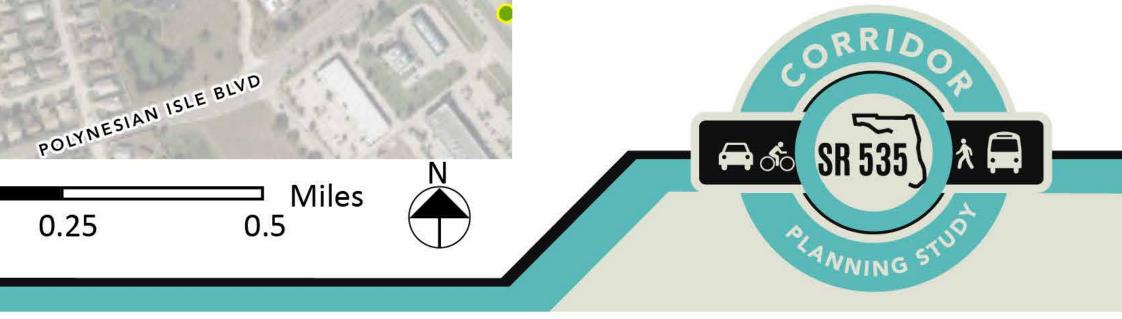
#### -International Drive: 77 Crashes

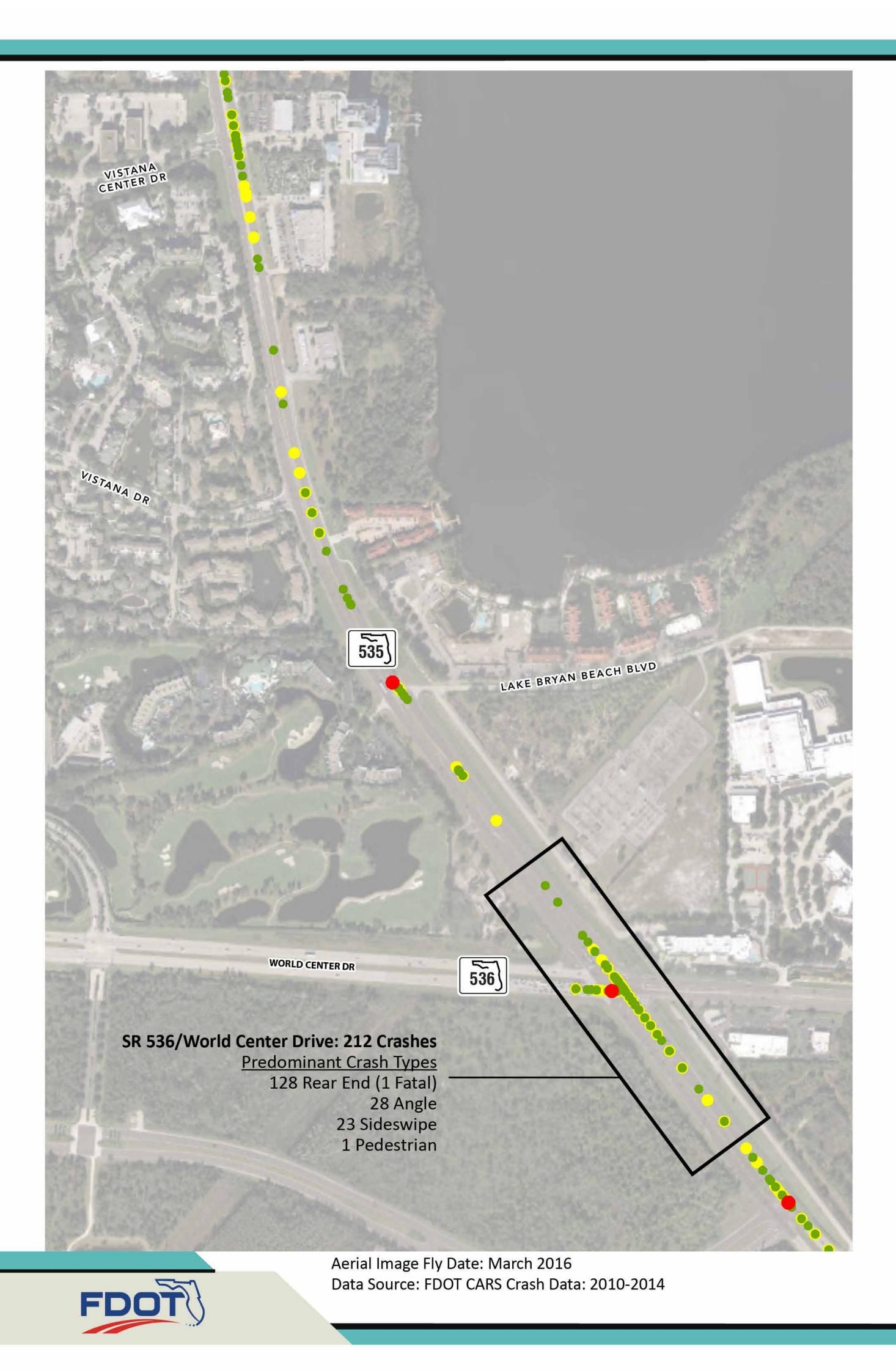
Predominant Crash Types 9 Left Turn (1 Fatal)

FACTORY

### 2010 - 2014 Crash Frequency: US 192 to SR 536 / World Center Drive

- Fatal Crash
- Injury Crash
- Property Damage Only Crash
- County Line







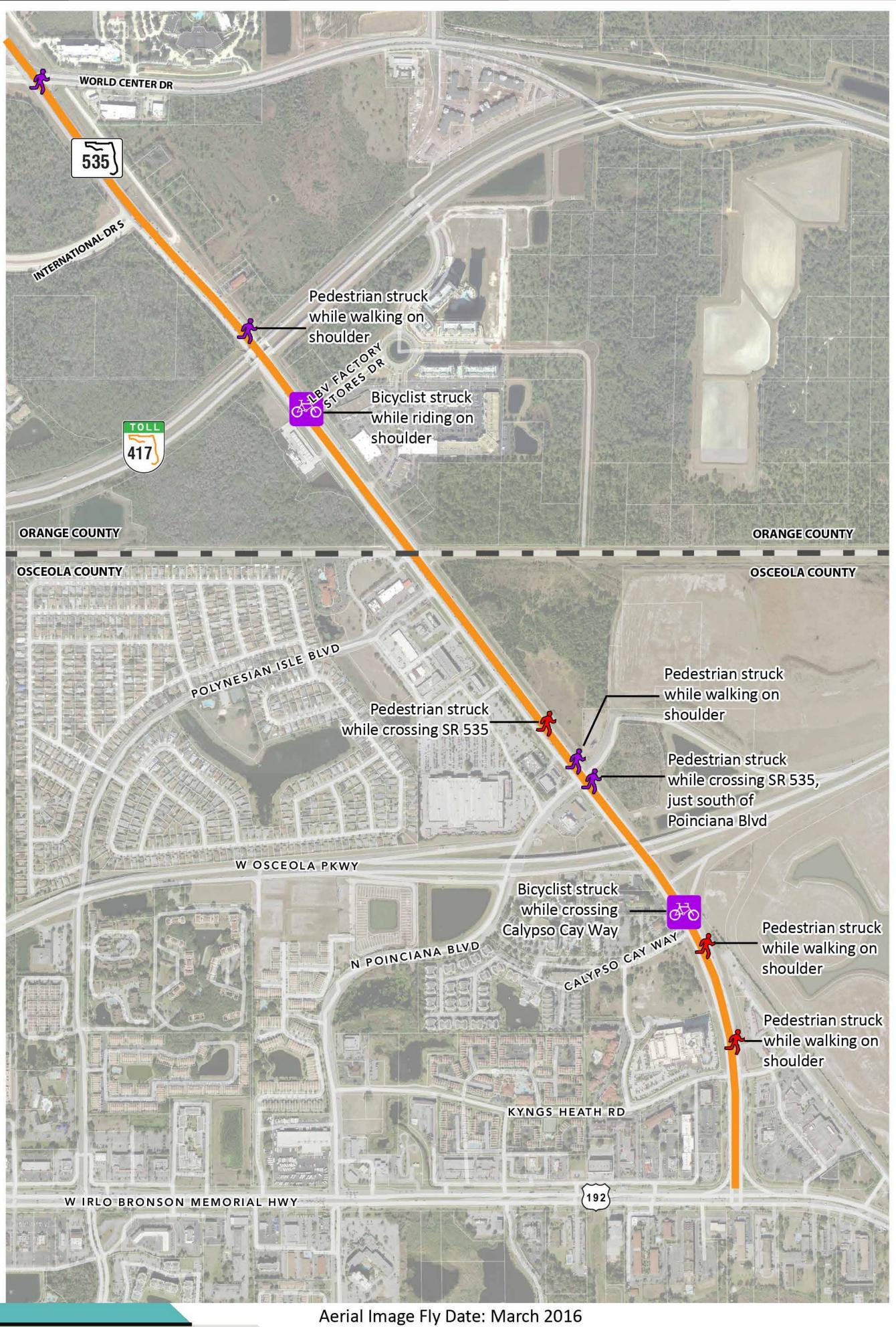
### 2010 - 2014 Crash Frequency: SR 536 / World **Center Drive to Vineland** Avenue

- Fatal Crash
- Injury Crash
- Property Damage Only Crash
- County Line

Vineland Avenue: 122 Crashes Predominant Crash Types 76 Rear End 14 Angle 10 Sideswipe

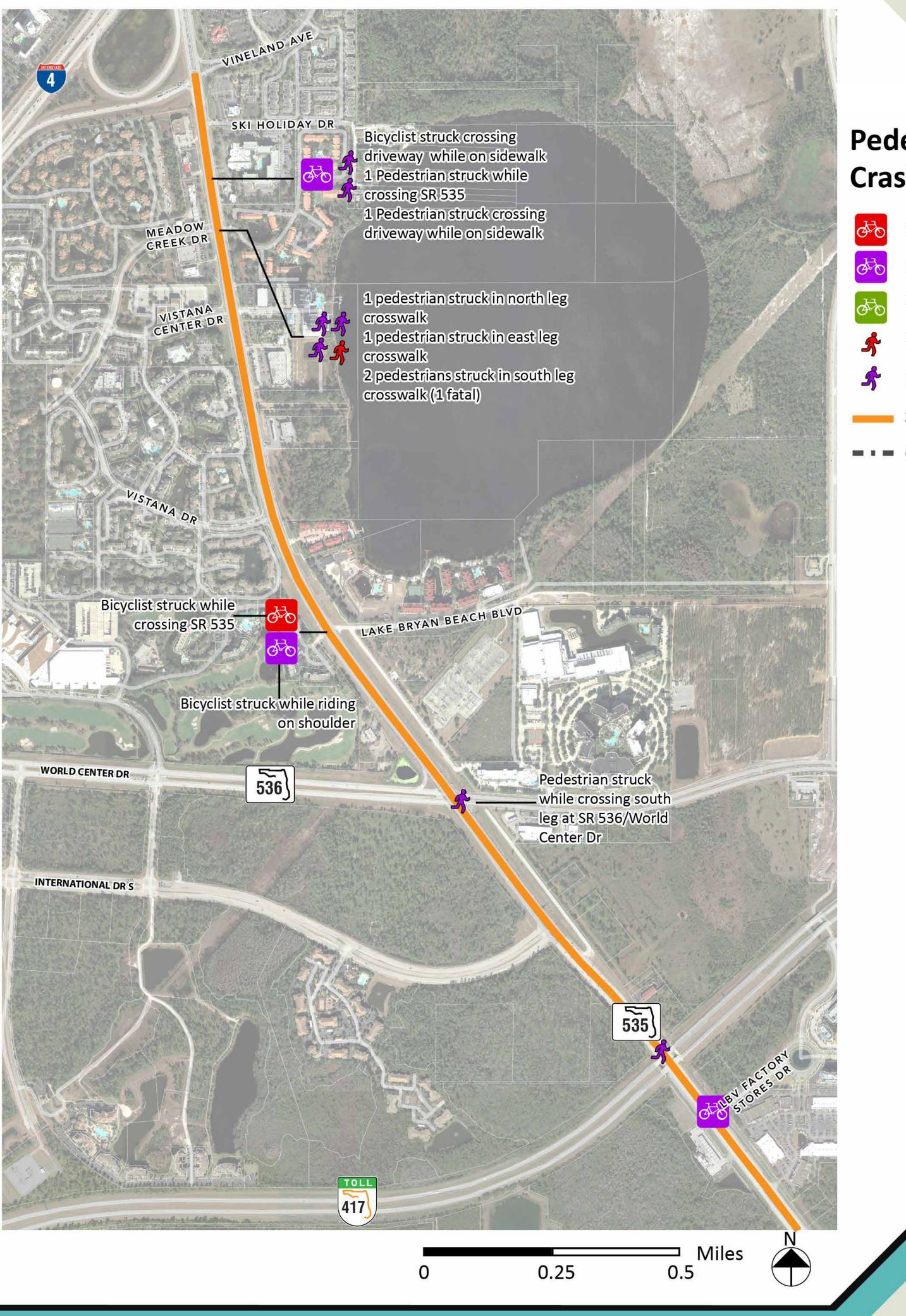
> Miles 0.5





FDOT

Data Source: FDOT CARS Crash Data: 2010-2014



### **Pedestrian and Bicycle** Crashes

- Fatal Bicycle Crash
- Injury Bicycle Crash
- Property Damage Only Bicycle Crash

⇔ 5 SR 535 × 🖨

- Fatal Pedestrian Crash
- Injury Pedestrian Crash
- **\_\_\_\_** Study Corridor
- County Line