



Central Avenue (SR 19) Corridor Study Pub

FM Number: 439756-1

Public Alternative Workshop January 30, 2017

Authority



This public meeting is being held in accordance with Chapter 120, Florida Statutes.

This project is being developed in accordance with the Civil Rights Acts of 1964 and 1968. Under Title VI and VIII of the Civil Rights Acts, public participation is solicited without regard to race, color, national origin, age, sex, religion, disability or family status. Persons wishing to express their concerns relative to FDOT compliance with Title VI may do so by contacting:

Jennifer Smith, FDOT District Five Title VI Coordinator

Jennifer.Smith2@dot.state.fl.us



Meeting Agenda

- SR 19 - CORRIDOR STUDY

- 1. Project Overview
- 2. Project Background
- 3. Review of Existing and Future Conditions
- 4. Preferred Alternatives
- 5. Next Steps









Project Overview and Purpose



The purpose of this project is to provide an enhanced multimodal transportation system which promotes the creation of a healthier community; incorporates complete streets design components; improves access to employment, retail, and institutional uses along the corridor; accommodates for future growth and economic development; and provides safe and convenient access to users of all ages and physical abilities.





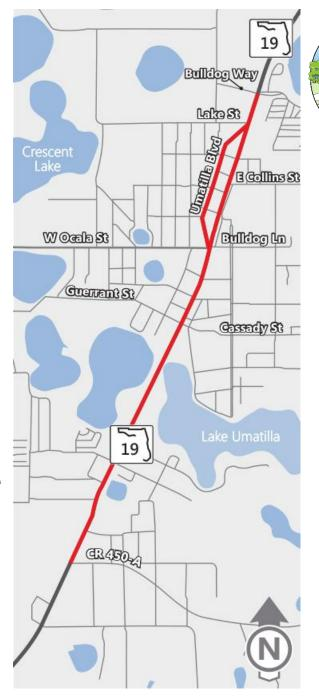




Study Area

- SR 19 from CR 450-A to Bulldog Way/ Olde Mill Stream RV Resort
 - 2.02 miles
 - Urban and rural cross sections
 - Primary north-south route
 between US 441 and SR 40
- Also includes Umatilla Blvd.
 - 0.56 miles
 - From W. Ocala St. to south of Lake St.
- Context Classifications:C2-Rural and C2T-Rural Town





Project Schedule







Planning Phase — Define the Problem Planning Phase – Define the Purpose and Need

Planning Phase — Define and Select Alternative(s)

October 2016 – January 2017

February 2017 – April 2017

May 2017 – April 2018



Project Goals



- Project requested by the MPO and City of Umatilla to coordinate the development of a future vision for SR 19 that establishes a multimodal approach to providing for future transportation needs.
- Community-based evaluation to determine how best to meet the needs of current and future users.
- Establish a long-term plan to guide evolution of the corridor that appropriately correlates the balance between land use and transportation planning.



Levels of Service



Signalized intersection analysis:

	AM Peak		PM Peak	
Intersection	LOS	Delay (sec)	LOS	Delay (sec)
SR 19 at Guerrant St/Cassady St	Α	9.0	Α	6.7
SR 19 at W Ocala St/Bulldog Ln	С	21.3	С	32.9
SR 19 at E Collins St	В	16.2	В	14.4

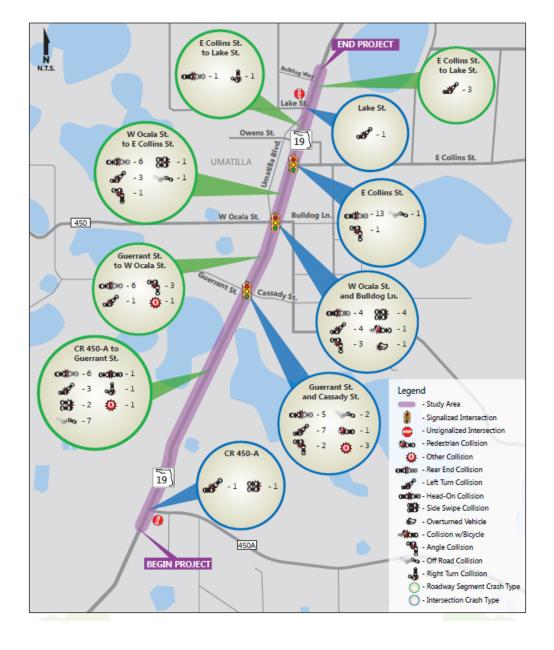
- Roadways operate satisfactorily at LOS D or better
- Reports of cut-through traffic during peak hours on Umatilla Blvd.



Safety

- Five years of crash data analyzed (2012-2016)
 - 124 total crashes
 - High Crash Intersections:
 - SR 19 at Guerrant St/Cassady St
 - SR 19 at E Collins St
 - All segments have average crash rates below statewide average







Sidewalk Gaps



Legend



- Signalized Intersection



- Bike Lane



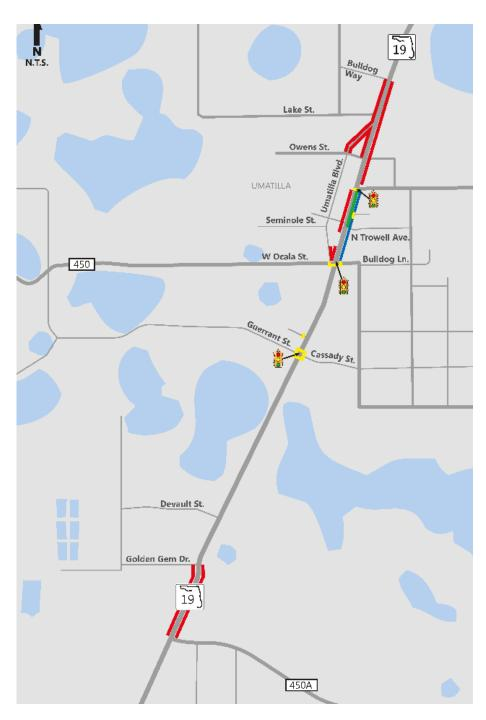
- Sidewalk Gaps



- Marked Crosswalks



- Multi-Use Path




Transit



- One route in Study Area which runs along SR 19
 - Route 4: Altoona to Zellwood
- Minimal amenities at most stops
- Accessibility challenges in some locations

Route	Span of Service	Service Frequency
4	Monday-Friday 7:15 AM to 7:15 PM	120 minutes







Future Conditions



- Historical traffic data shows no future growth in traffic volumes
- Assumed 0.5% growth for conservative estimate

SR 19
CR 450-A to W Ocala St.

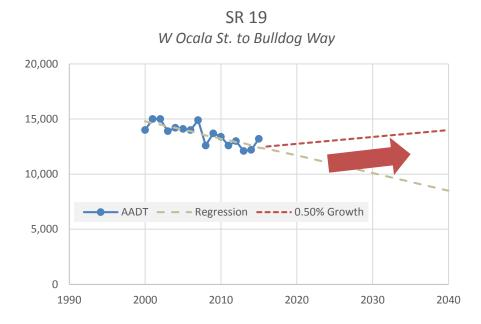
20,000

15,000

AADT — Regression — 0.50% Growth

5,000

1990 2000 2010 2020 2030 2040



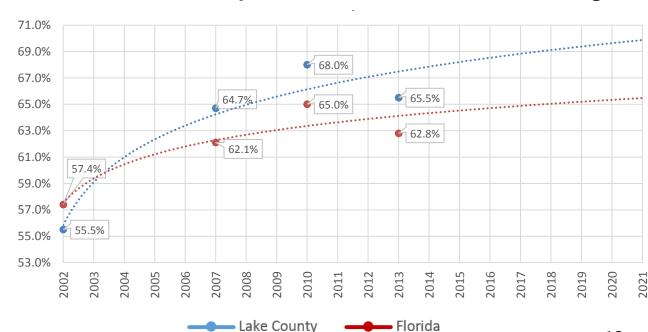


Community Health



- Data from Florida Hospital Waterman 2016 Community Health Needs Assessment examined
- 2016 CHNA identified the most pressing and feasible issues to tackle and included:
 - Asthma
 - Diabetes
 - Obesity

Percent of Adult Population who are Obese or Overweight





Public Kick-Off Workshop (April 25, 2017)



- General summary of written comments received:
 - Sidewalks: "It would be wonderful to complete the sidewalks for the missing sections"

Bike Lanes:

- "I'm not sure bicycle lanes are needed"
- "Please don't reduce amount of traffic lanes

 can possibly reduce width of medians to
 make room for paths"
- One way pair: "Not a fan of one way pair",
 "No One-ways!!!"
- Roundabout at Bulldog Ln/W Ocala St:
 - "Do not want to see a roundabout"
 - "Roundabout @ 5-way could be a good idea"



"Please don't put in a roundabout"



CommentFo	rm FDOT
SR 19 Corridor Study FM # 439756-1	(0)
Public Kick-Off Meeting – April 25, 2017	160 29
Your comments are important! Ple	ease use the space below to express you
input about this project.	, , , , , , , , , , , , , , , , , , , ,
	6.11
net decementatid in eka projection in Yureker, as eka prices for hornily entl 5-10 years, formilis in ekst grieta Astr reserves and places like desirap d'Oc	icreasing krefii sedicous abou thoutille wholes. Claimsent size (Disay, ale) was che re- lands were consult dest cole more cost affector and comes circuming desfit che template. The fugures common what fullion krefoi

Identified Needs

An enhanced multimodal system is needed to create a healthy community which provides improved accommodations for walking, bicycling, and using transit along the corridor. Furthermore, there is a need to improve safety and operations along the corridor. These needs are based on the following observations:





Lack of bicycle facilities



Sidewalk gaps



Bus stops with minimal amenities



Documented safety concerns



Driveways and median openings that do not meet current standards



High level of delay for side streets



Trends indicating an increase in chronic diseases amongst the adult population



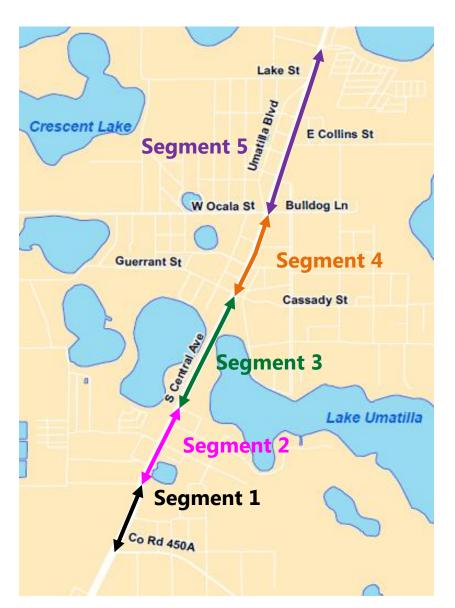


Overview of Preferred Alternatives



Segment Map for Typical Sections



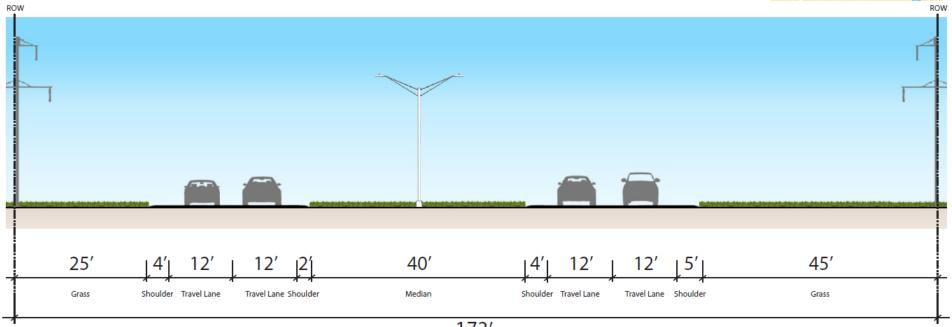




Segment 1 (CR 450A to Golden Gem Dr)

- Existing Conditions
- Issues: Lack of bicycle facilities, intermittent sidewalks





173′

RIGHT-OF-WAY

Posted Speed: 45/40 MPH

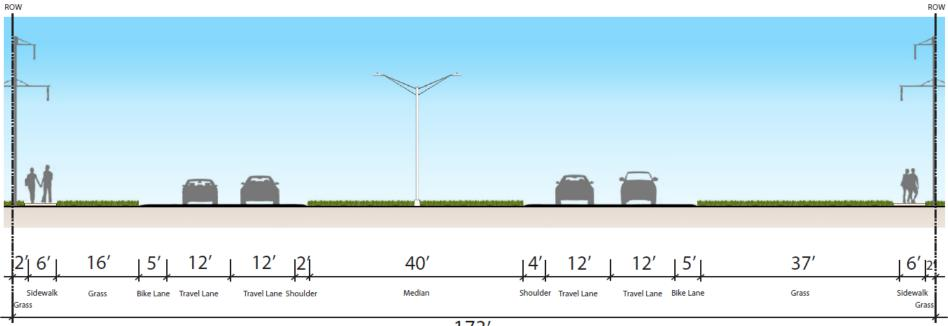


Segment 1 (CR 450A to Golden Gem Dr)

Preferred Alternative:

- Add on-street bicycle lanes.
- Construct sidewalks where missing





173′

RIGHT-OF-WAY

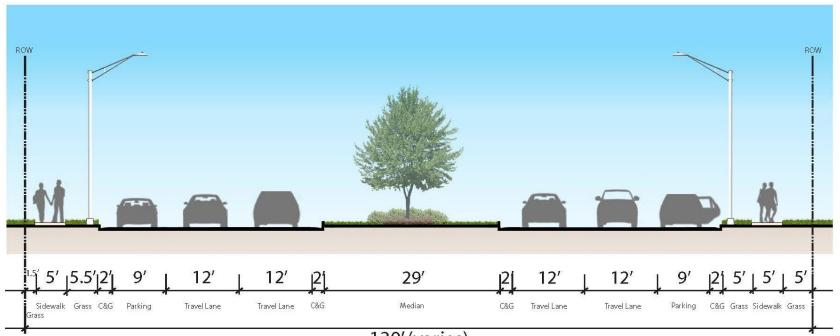
Posted Speed: 45/40 MPH



Segment 2 (Golden Gem Dr to Mebane St)

- Existing Conditions
- Issue: Lack of bicycle facilities





130' (varies)

RIGHT-OF-WAY

Posted Speed: 40 MPH

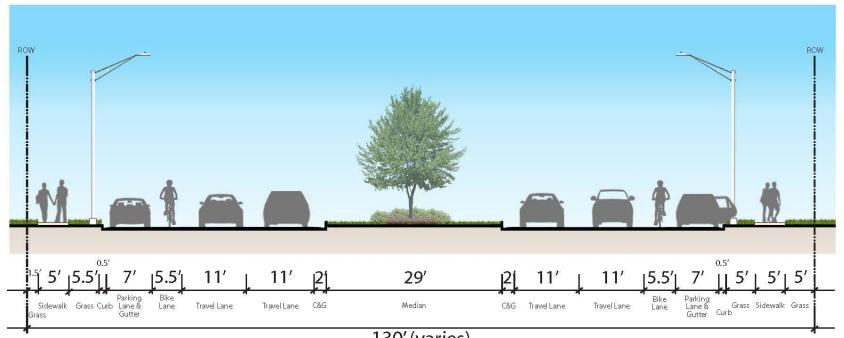


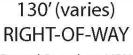
Segment 2 (Golden Gem Dr to Mebane St)

Short Term Preferred Alternative (included in 3R):

Reduce travel lane width, add on-street bicycle lanes







Posted Speed: 40 MPH

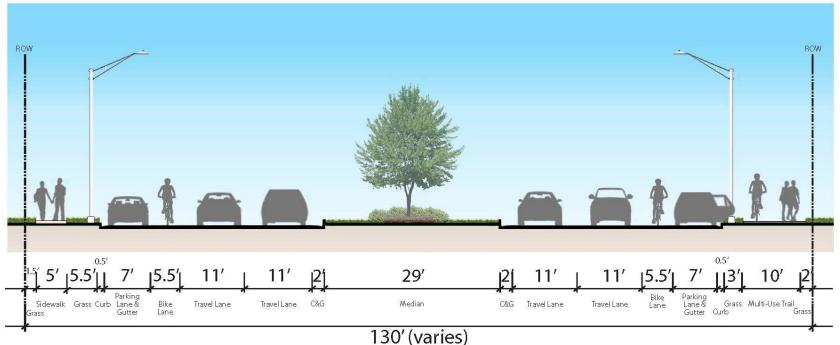


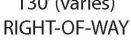
Segment 2 (Golden Gem Dr to Mebane St)

Long Term Preferred Alternative:

 Reduce travel lane width, add on-street bicycle lanes, construct Multi-use Trail (need to reconstruct driveways)







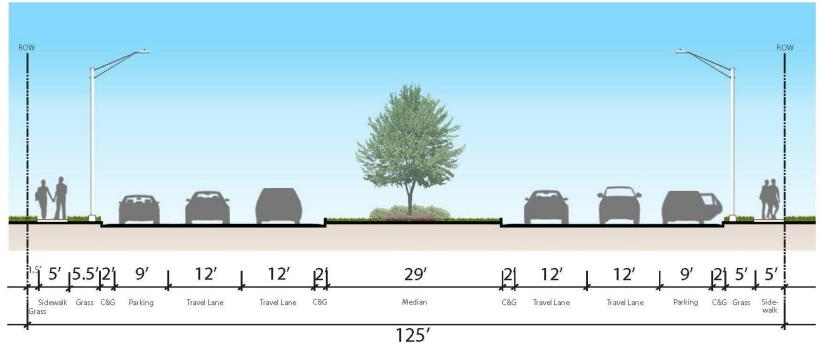
Posted Speed: 40 MPH



Segment 3 (Mebane St to Cassady St)

- Existing Condition
- Issue: Lack of bicycle facilities





RIGHT-OF-WAY

Posted Speed: 40/35 MPH

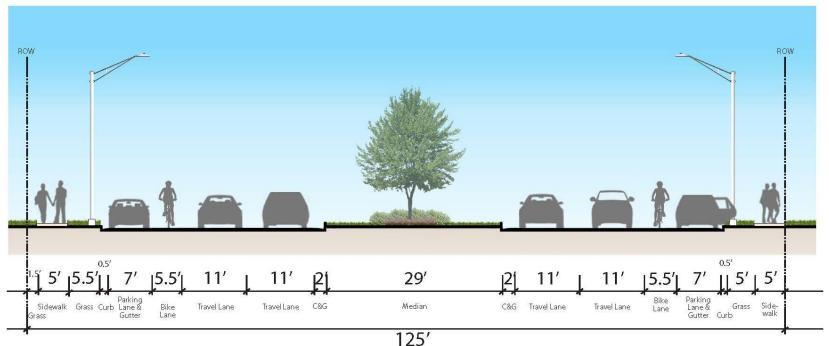


Segment 3 (Mebane St to Cassady St)

Short Term Preferred Alternative (included in 3R):

Reduce travel lanes, add on-street bicycle lanes







Posted Speed: 40/35 MPH

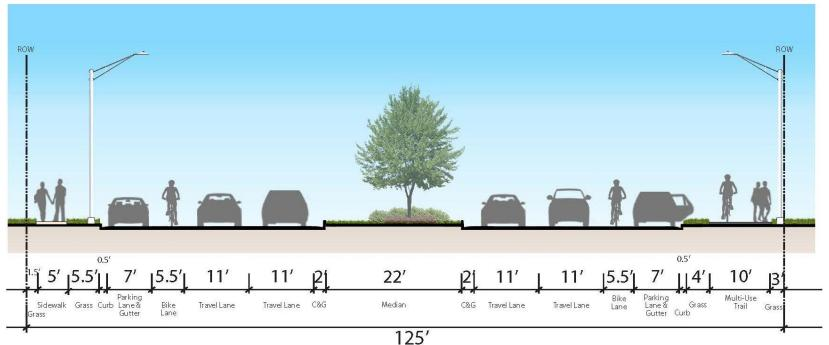


Segment 3 (Mebane St to Cassady St)

Long Term Preferred Alternative

- Reduce median and travel lane widths
- Relocate NB direction curbs and utility poles for multi-use trail





RIGHT-OF-WAY

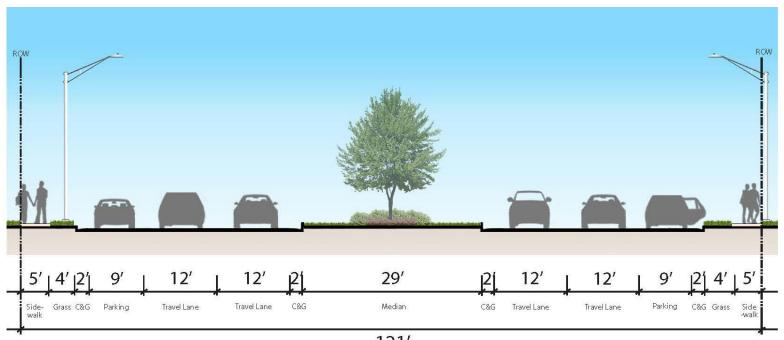
Posted Speed: 40/35 MPH



Segment 4 (Cassady St to Bulldog Ln)

- Existing Condition
- Issue: Lack of bicycle facilities





121' RIGHT-OF-WAY

Posted Speed: 35 MPH

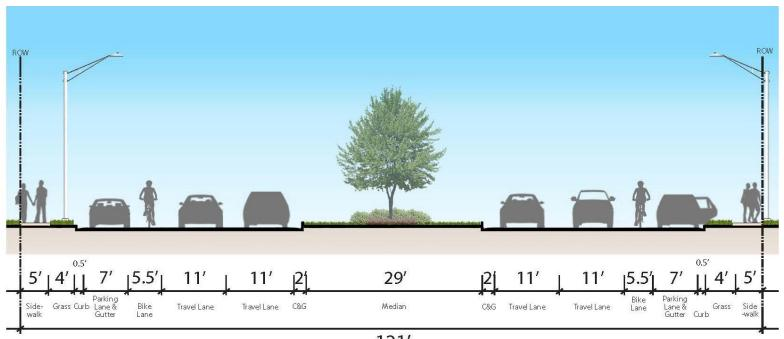


Segment 4 (Cassady St to Bulldog Ln)

Preferred Alternative (included in 3R):

Reduce travel lanes, add on-street bicycle lanes







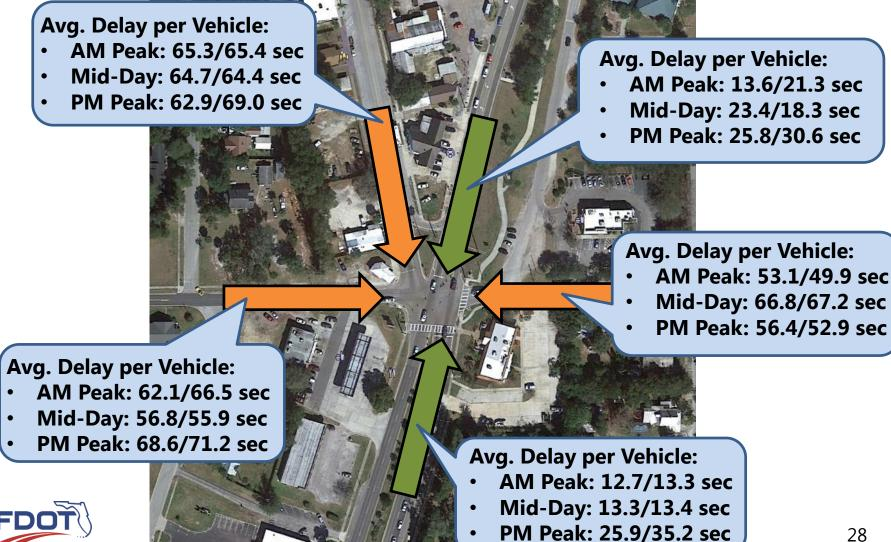
Posted Speed: 35 MPH



Traffic Operations

XX/XX: Existing/Year 2040

- SR 19 at Bulldog Ln/W Ocala St
 - No change in operations from existing to year 2040 conditions



"Five Points" Intersection



XX/XX: Year 2040 No Build with Optimized Timings/Year 2040 Roundabout

Avg. Delay per Vehicle:

AM Peak: 56.3/11.7 sec

Mid-Day: 48.4/10.4 sec

PM Peak: 63.5/9.7 sec

Avg. Delay per Vehicle:

• AM Peak: 17.3/8.2 sec

• Mid-Day: 24.1/6.6 sec

PM Peak: 26.1/7.0 sec

Avg. Delay per Vehicle:

• AM Peak: 34.6/10.4 sec

• Mid-Day: 49.7/13.5 sec

PM Peak: 41.4/15.7 sec

Avg. Delay per Vehicle:

• AM Peak: 49.0/12.4 sec

• Mid-Day: 38.8/11.4 sec

PM Peak: 61.5/12.0 sec

Avg. Delay per Vehicle:

AM Peak: 10.7/6.1 sec

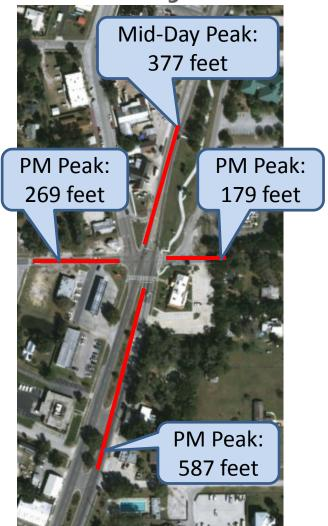
Mid-Day: 11.6/6.5 sec

PM Peak: 23.3/9.5 sec



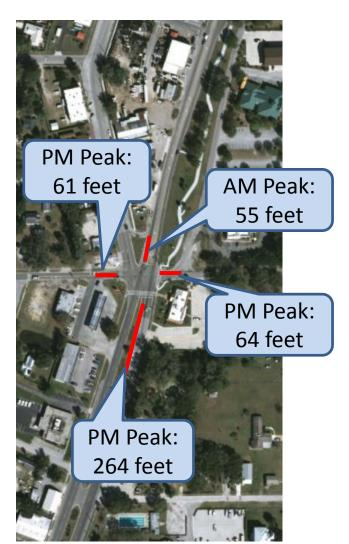
"Five Points" intersection

Year 2040 No Build with Optimized Timings





Year 2040 with Roundabout





Segment 5 (Bulldog Ln to Bulldog Way)

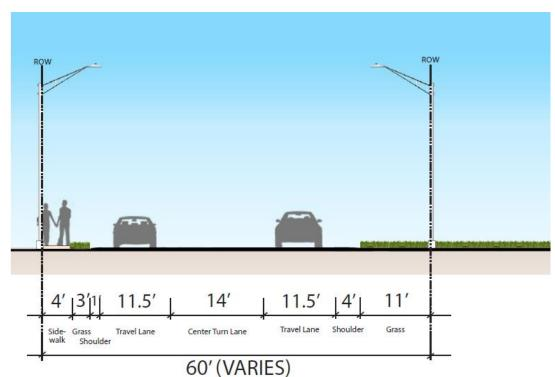
Existing Condition

Issue: Gaps in bike/pedestrian facilities











RIGHT-OF-WAY

Posted Speed: 35 MPH

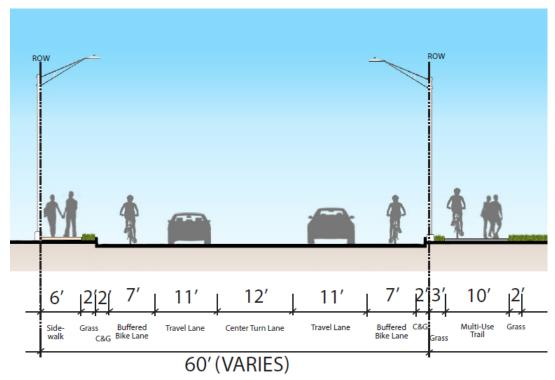
Segment 5 (Bulldog Ln to Bulldog Way)

Preferred Alternative: Urban cross section, reduce travel lanes, expand sidewalks, extend existing multi-use trail











RIGHT-OF-WAY

32

Intersection of SR 19 at Lake St and Umatilla Blvd



- Roundabout at Lake St and SR 19
- Reconfigure SR 19 and Umatilla Blvd intersection





Planning Level Cost Estimates



Segment	Time Frame	From	То	Cost	Comments
1	Short-Term	CR450a	Golden Gem Rd	\$550,000	
2 & 3	Short-Term	Golden Gem Rd	Cassady St	\$1,250,000	Included in 3R
2 & 3	Long-Term	Golden Gem Rd	Cassady St	\$1,150,000	
4	Short-Term	Cassady St	Bulldog Ln	\$1,950,000	Included in 3R
5	Long-Term	Bulldog Ln	Bulldog Way	\$8,900,000	
Total				\$13,800,000	



Next Steps



Prepare Planning Summary Report





Questions/Comments?



Contact Us!

Judy Pizzo, MSURP

Planning Project Manager

Planning & Environmental Management Office

FDOT District 5

Judy.pizzo@dot.state.fl.us

386-943-5167

Curt Ostrodka, AICP, LEED AP

Director of Community Planning

VHB

costrodka@vhb.com

407-839-4006



Project information will be posted on:

http://www.cflroads.com/project/439756-1/SR_19_Umatilla